French Forecasters Workstation Synergie-Next

Synopsis Project

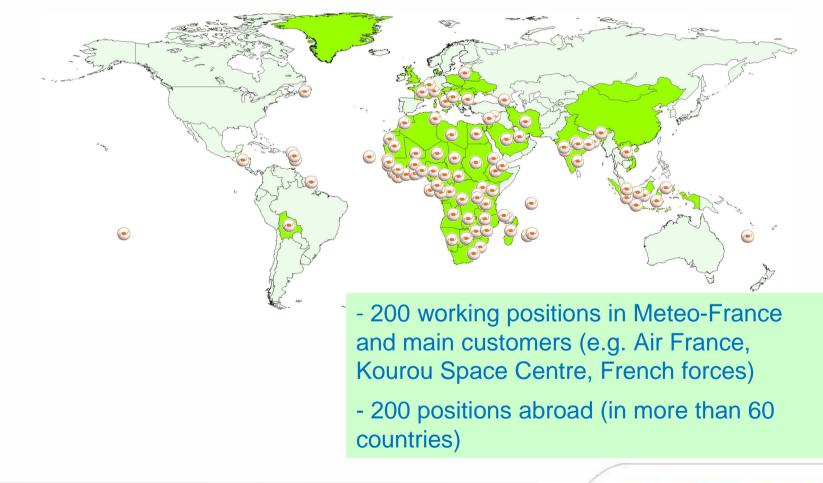
A. Lasserre-Bigorry
F. Marty
<u>H. Vandeputte</u>
<u>J. Nicolau</u>
P. Salerno





Context

Synergie is smoothly moving to Synergie-Next.









Synopsis Project

Meteo-France National Project

• Started in 2010, end planned in 2016



- Joint development by Météo-France and Météo-France International (MFI)
- Aim : a new workstation, developed in the form of interoperable services (SOA) for forecasters from
 - Météo-France
 - Institutional partners (French forces, hydrology, forest fires, ...)
 - Commercial clients (CNES, French Electricity board, ...)
 - Export with MFI
- 2 main phases :
 - Visualization functionalities (end 2013)
 - Production functionalities (end 2015)





EGOWS 02-05 June 2014




- 1) Interoperability
- 2) Zooming & panning free of geographic area (GIS functionalities)
- 3) Adaptive User Interface (lot of data !)
- 4) GUI « customizable » (bookmark, preferences)
- 5) Continuous link between past and future data (seamless vision)





Main technical specifications

- 1) « OGC » Rules and SOA (Service-Oriented Architecture)
- 2) Multi-platform GUI and automatic deployment
- 3) Flexible architecture server (eg standalone)
- 4) Horizontal Scalability and high performance (challenge !)
- 5) Dynamic adaptation to the data flow



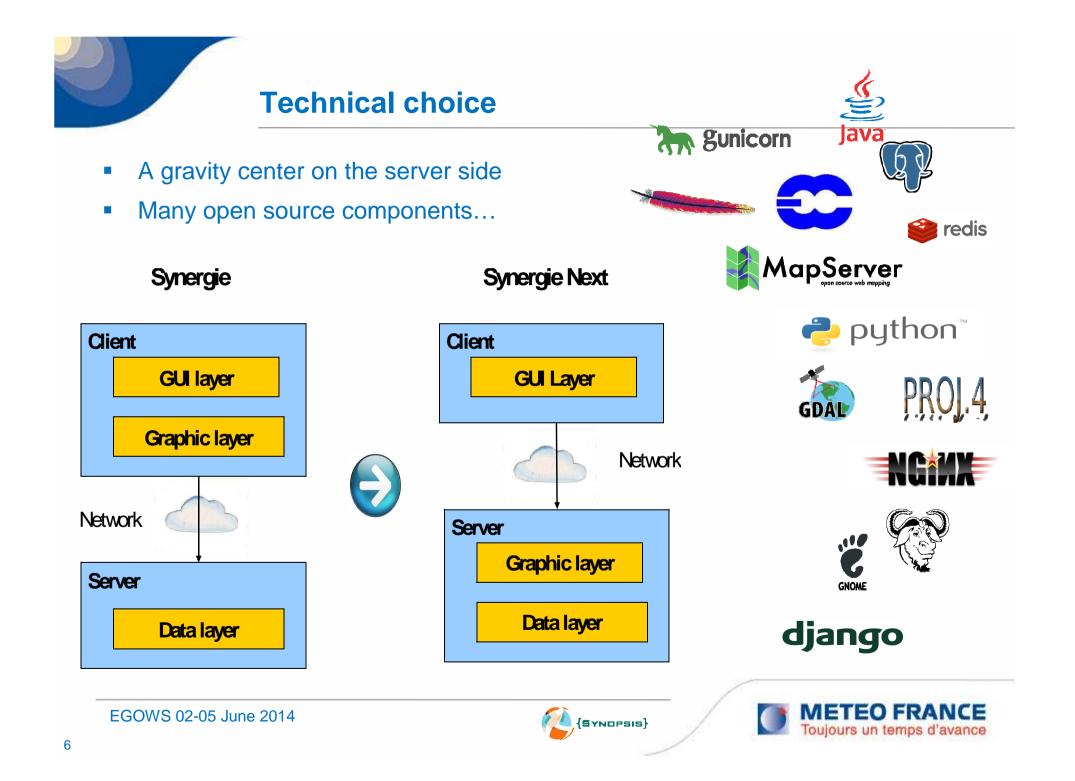








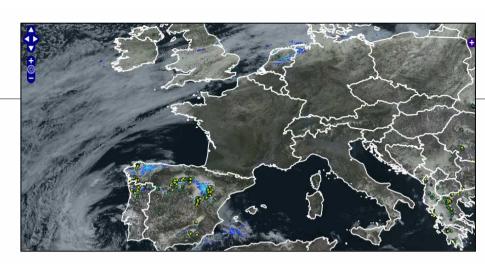


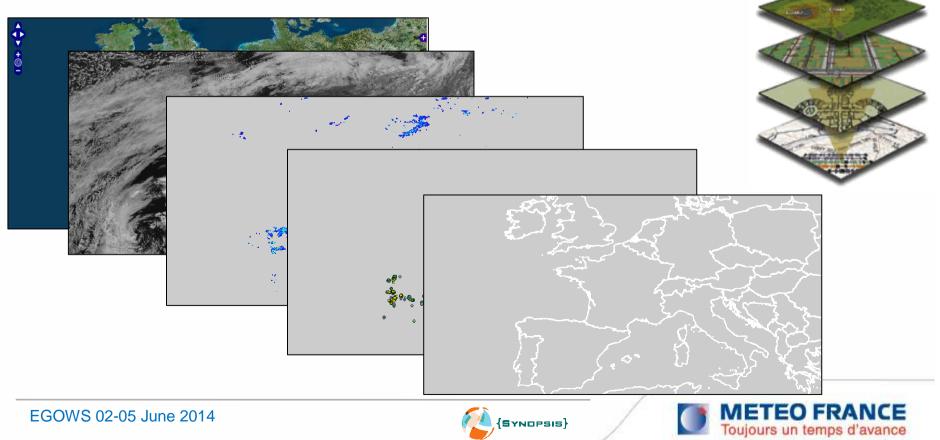




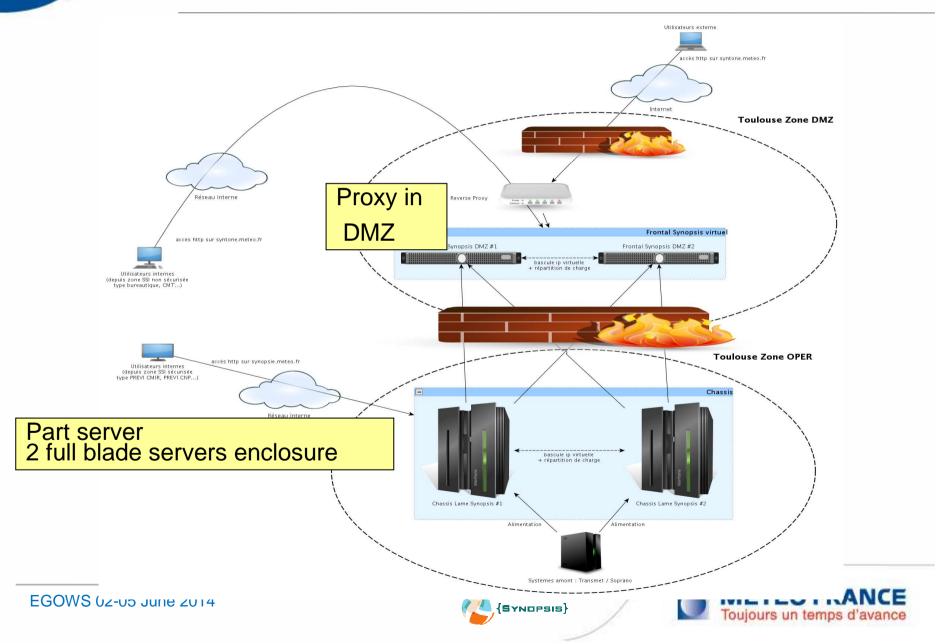
Several layers are requested from the client to the WMS server







Technical choice : Hardware infrastructure







Panel of users supporting the project

They:

- Test versions under development : performance, ergonomics, new functionalities and non regression
- Complete anomaly sheets
- Give precisions on some specifications upon request from developers
- Help to train other users







Users documentation

- Choice of an editorial process (SCENARI/DOKIEL)
- Production process of homogeneous structured documents
- Block Writing independent from the final look (WYSIWYM)
- Easy update
- Use of a documentary model which can be adapted to each client
- Easy versioning
- Different outputs (online web, pdf, ppt, …) → direct access from the GUI



















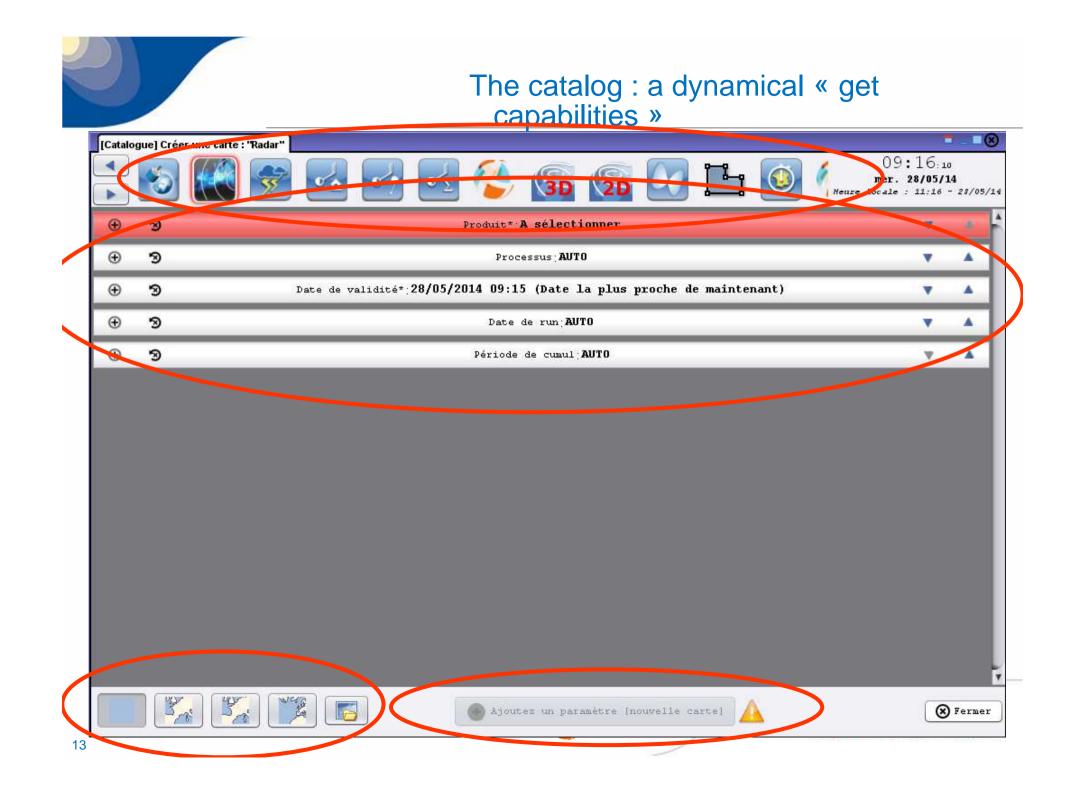


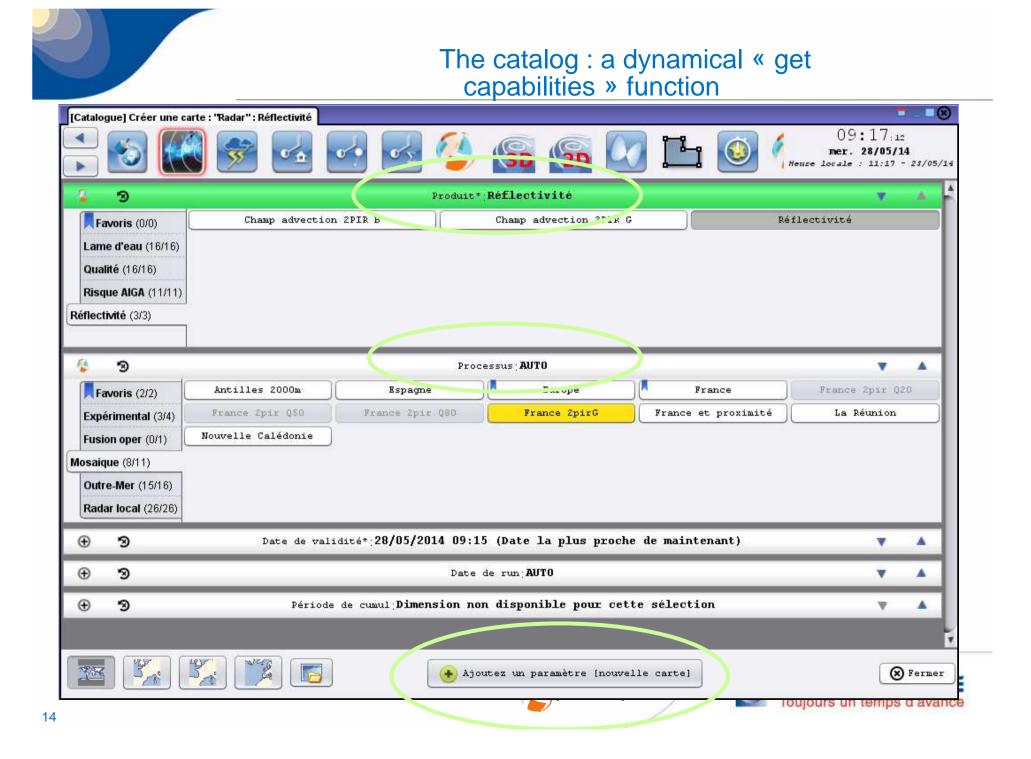
Shared into :

- Menu bars : in principle, all functionalities are available for all users !
- General functionalities area (all users)
- Specialized functionalities area
- Personal functionalities area \rightarrow customization











Map +Reflectivity RADAR

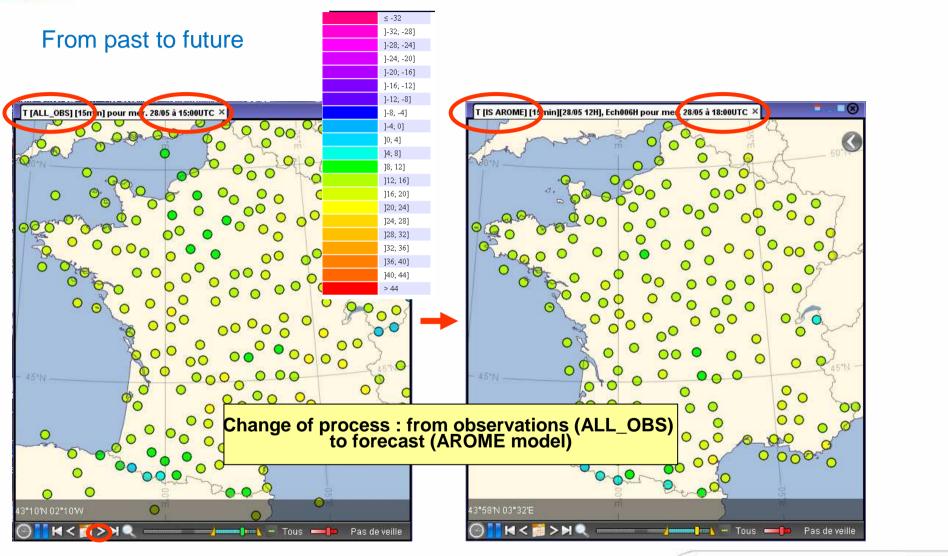








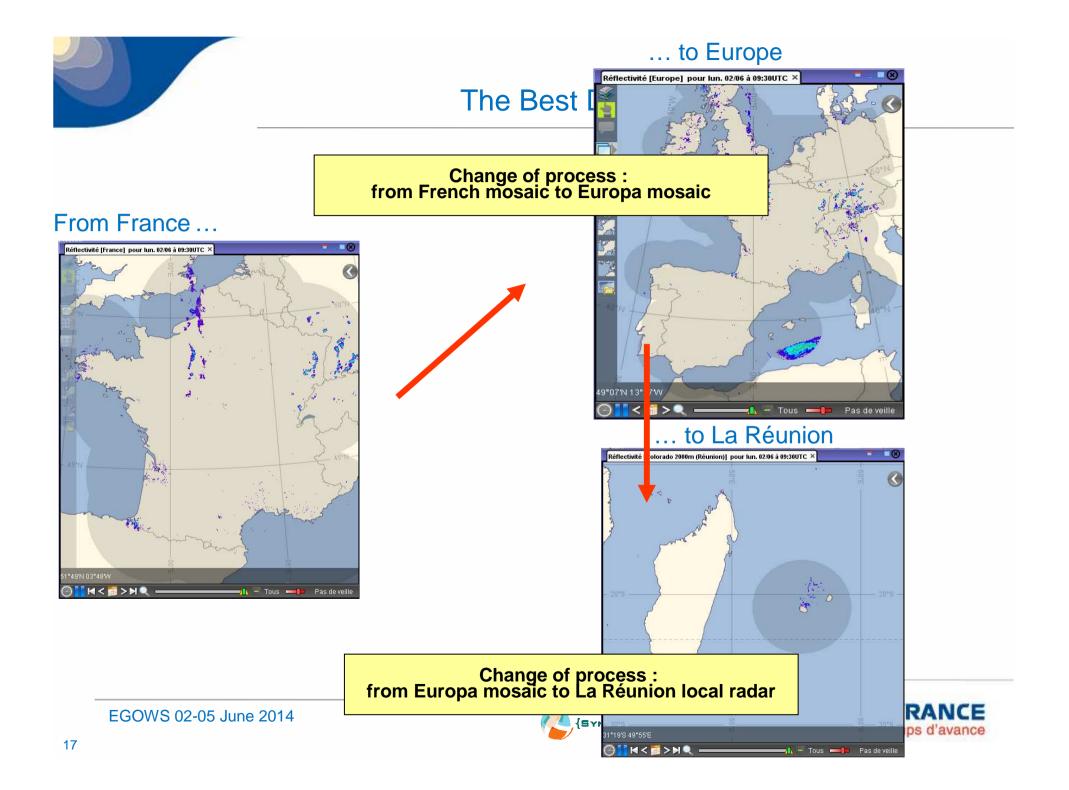
The Best Data Set ...



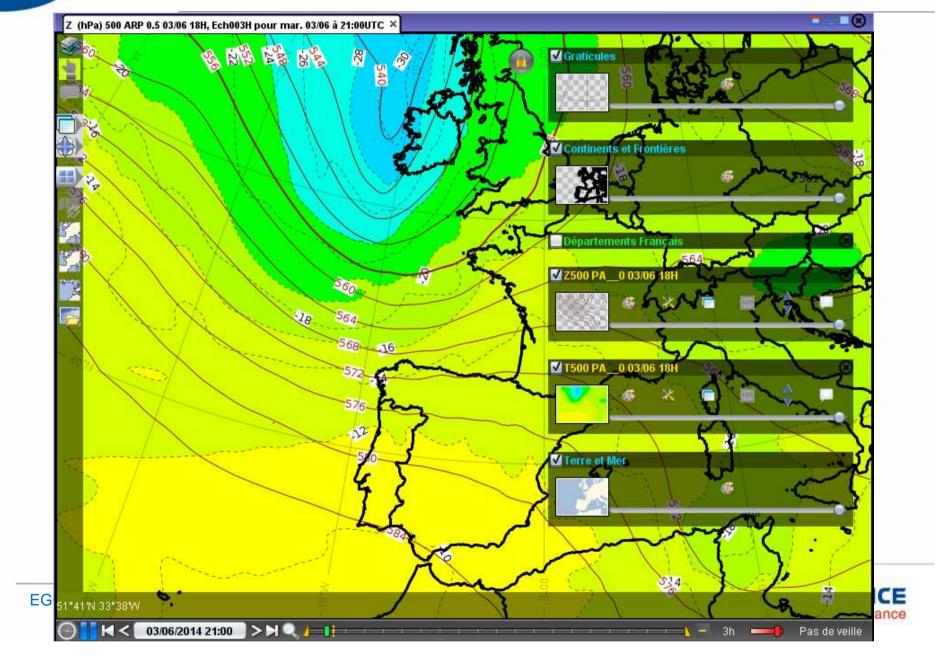
EGOWS 02-05 June 2014





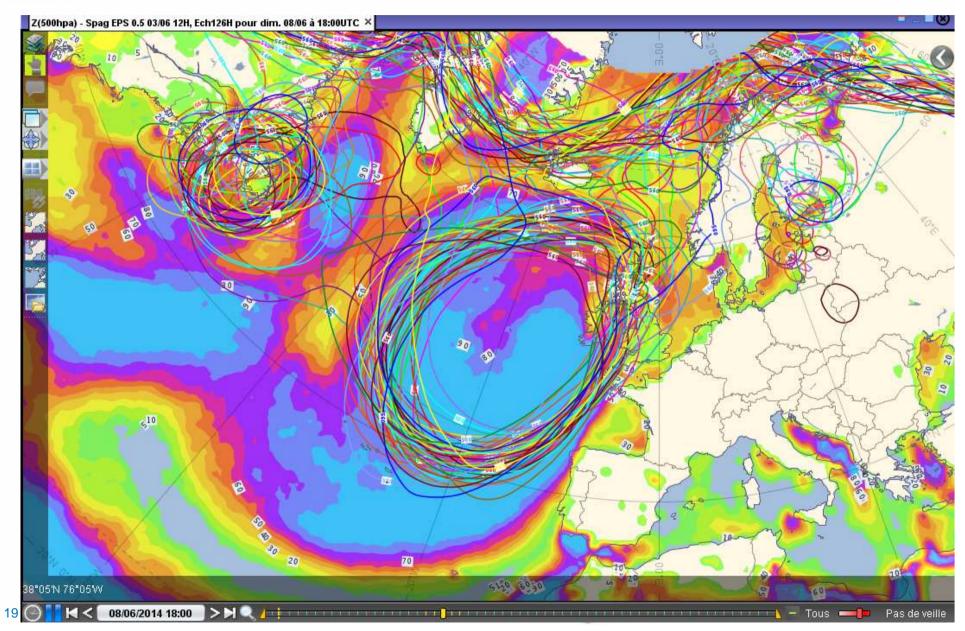


Model

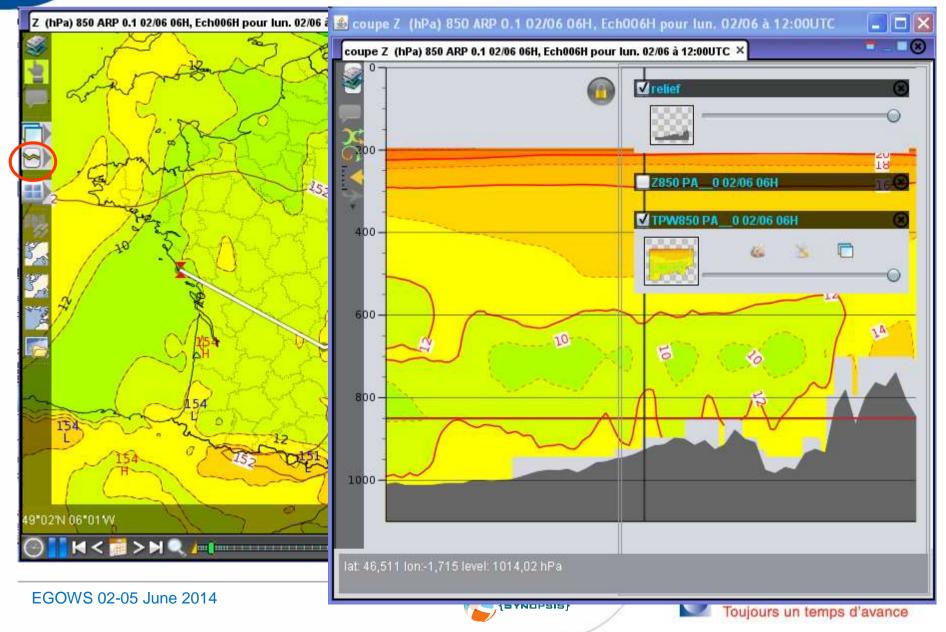




Ensemble forecasting

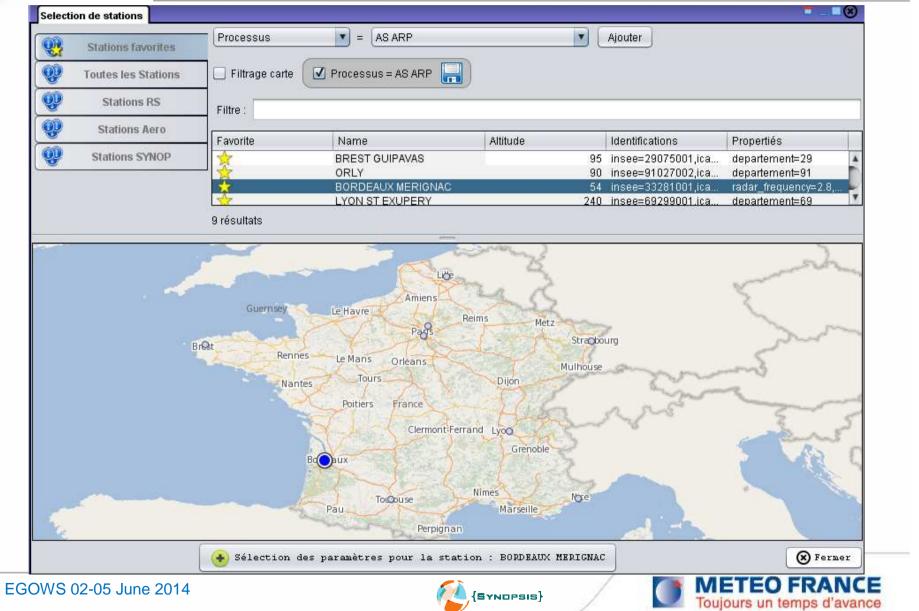


Cross section





Stations selector



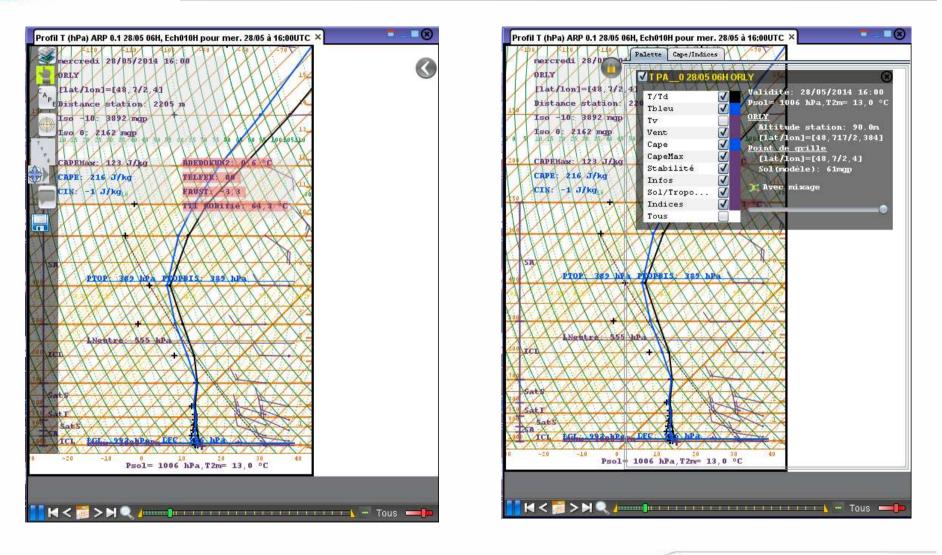


Time series

			A	S ARP) []	de BORDEAUX MER	RIGNAC
30						$\overline{\Lambda}$
822			Tableaux : Chargement	×	1	7 12
25				6 .	(B) Cha	argement
v 20	A I		Affichage de l'éleme	nt 1 à 24 sur 432 éléments	Premier	t 1 2 3 4 5 Suivant
Degré Celsius (°C) 50		Y	Temps	T (°C): [9.8/23.8]	T (°C): [11.5/29.0]	T (°C): [12.6/23.0]
C		1	09/06/2014 06:00		19.1	
un 15		-	09/06/2014 03:00		18.2	
De	N N	1	09/06/2014 00:00		19.6	
	• 10		08/06/2014 21:00		22,4	
10			08/06/2014 18:00		28.4	
			08/06/2014 15:00		29.0	
			08/06/2014 12:00		27.5	
5	jun 2. jun	3.	08/06/2014 09:00		24.9	
1.75		~	08/06/2014 06:00		17.9	
			08/06/2014 03:00		16.8	
			08/06/2014 00:00		17.5	
			07/06/2014 21:00		19.5	
			07/06/2014 18:00		24.7	
			07/06/2014 15:00		25.7	
			07/06/2014 12:00		23.9	
			07/06/2014 09:00		22.4	
			07/06/2014 06:00		18.4	
			07/06/2014 03:00		18.3	
			07/06/2014 00:00		19.9	



Vertical profiles

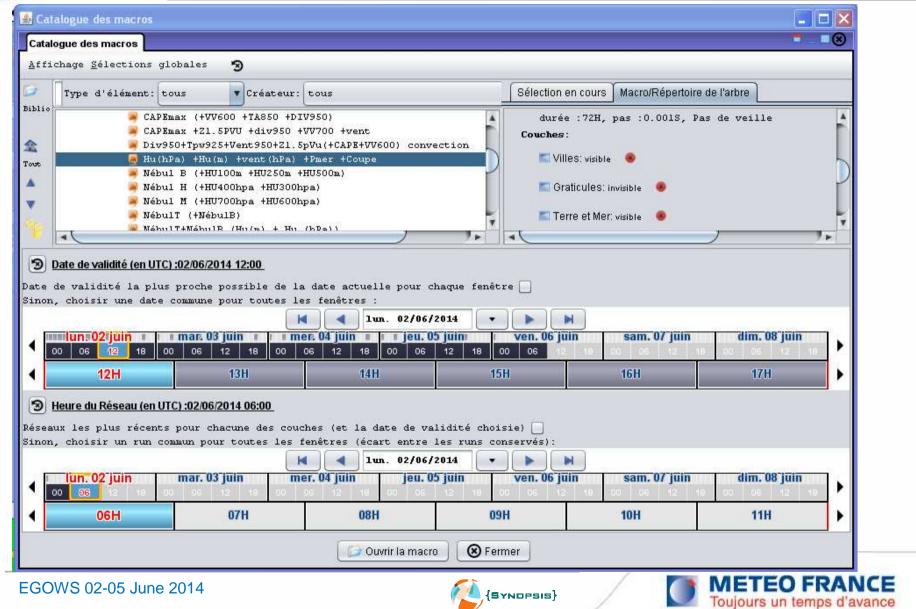




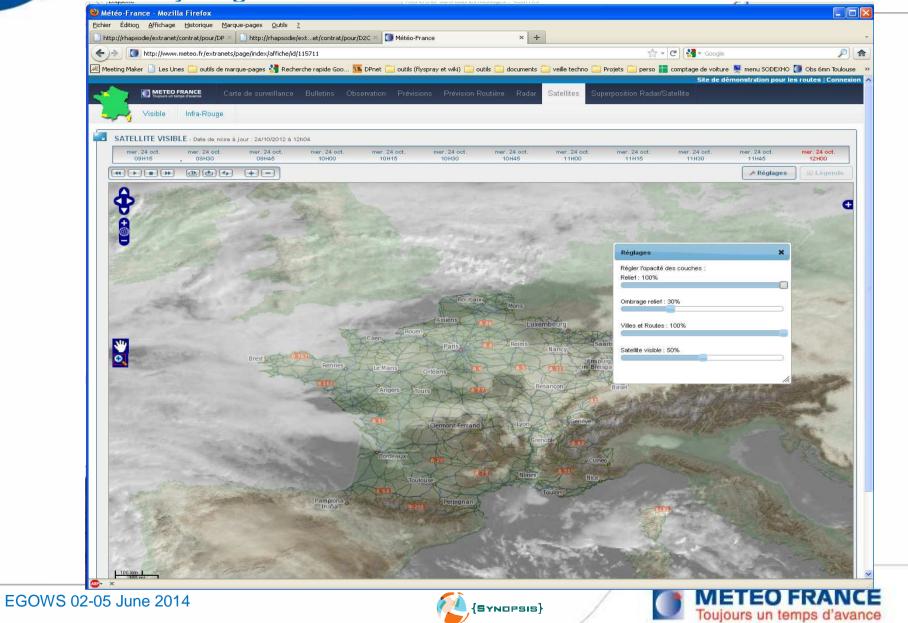




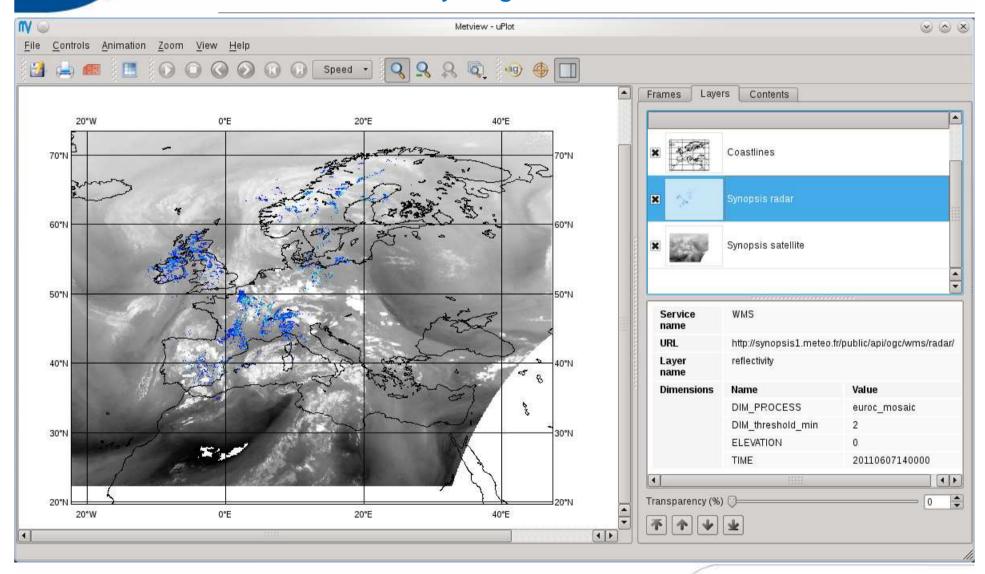
Macros



Synergie-Next server for our clients web site



Synergie-Next with Metview









Thanks for your attention !



More details in demo session

EGOWS 02-05 June 2014



